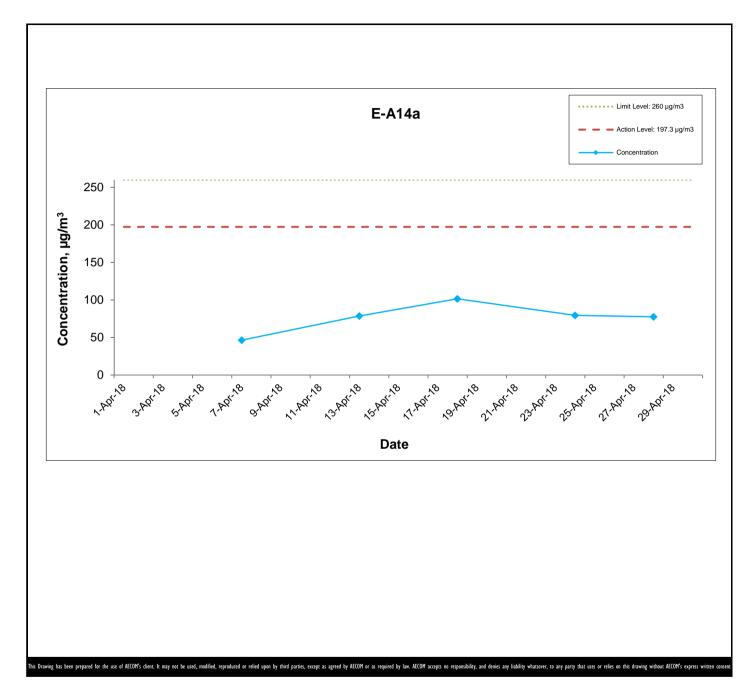
Appendix G Air Quality Monitoring Results

24-hour TSP Monitoring Results at Station E-A14a (Block B, Merit Industrial Centre)

	Weather	Air	Atmospheric	Flow Rate	(m³/min.)	Av. flow	Total vol.	Filter W	eight (g)	Particulate	Elapse	e Time	Sampling	Conc.
Date	Condition	Temp. (°C)	Pressure (hPa)	Initial	Final	(m³/min)	(m ³)	Initial	Final	weight(g)	Initial	Final	Time(hrs.)	(µg/m³)
07-Apr-18	Sunny	18.0	1023.6	1.31	1.31	1.31	1889.3	2.5926	2.6803	0.0877	6595.02	6619.02	24.00	46.4
13-Apr-18	Sunny	26.7	1011.7	1.31	1.31	1.31	1889.3	2.5681	2.7167	0.1486	6619.02	6643.02	24.00	78.7
18-Apr-18	Sunny	22.5	1015.8	1.31	1.31	1.31	1889.3	2.5746	2.7664	0.1918	6643.02	6667.02	24.00	101.5
24-Apr-18	Sunny	25.2	1009.9	1.31	1.31	1.31	1889.3	2.6783	2.8284	0.1501	6667.02	6691.02	24.00	79.4
28-Apr-18	Sunny	24.5	1015.0	1.31	1.31	1.31	1889.3	2.5830	2.7297	0.1467	6691.02	6715.02	24.00	77.6
													Average	76.7
													Minimum	46.4
													Maximum	101.5



Central Kowloon Route - Kai Tak West (Contract No. HY/2014/07)



Graphical Presentation of Impact 24-hour TSP Monitoring Results

Date: May 2018 Appendix G

Appendix G Air Quality Monitoring Results

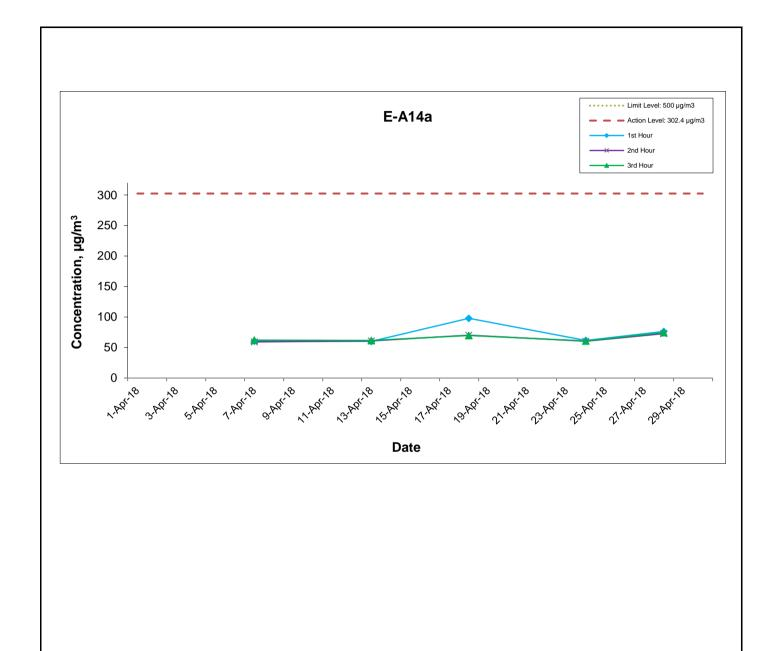
1-hour TSP Monitoring Results at Station E-A14a (Block B, Merit Industrial Centre)

Min

Max

59.2 97.9

	Start	1st Hour	2nd Hour	3rd Hour
	Time	Conc.	Conc.	Conc.
Date	(hh:mm)	(µg/m³)	(µg/m³)	(µg/m³)
07-Apr-18	13:05	60.6	59.2	62.0
13-Apr-18	14:40	60.1	60.9	61.7
18-Apr-18	13:30	97.9	70.2	69.8
24-Apr-18	13:10	61.7	60.2	60.8
28-Apr-18	14:15	76.2	72.8	74.4
			Average	67.2



Central Kowloon Route - Kai Tak West (Contract No. HY/2014/07)

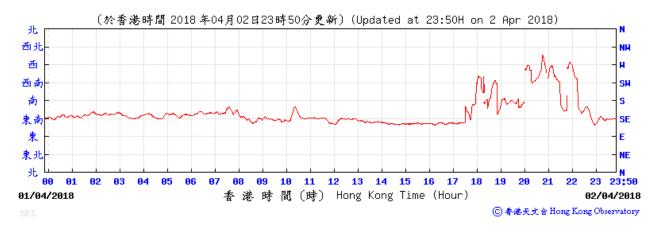


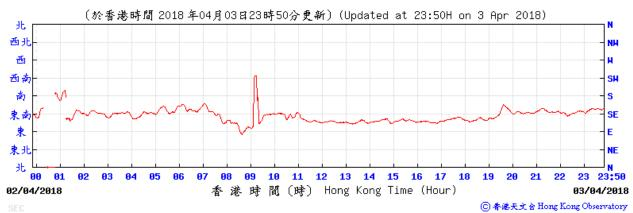
Graphical Presentation of Impact 1-hour TSP Monitoring Results

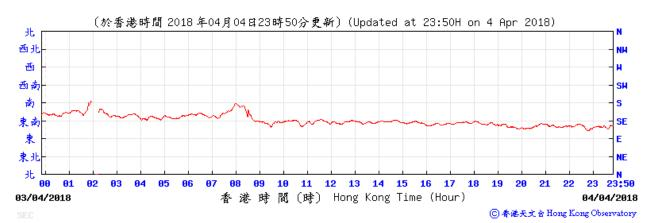
Date: May 2018 Appendix G

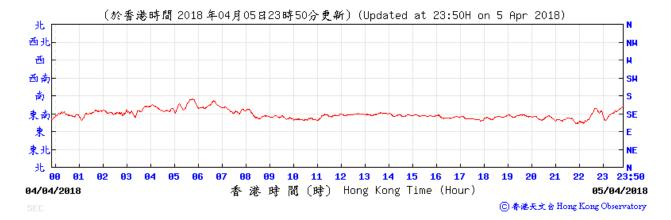
This Drawing has been prepared for the use of AECOM's client. It may not be used, modified, reproduced or relied upon by third parties, except as agreed by AECOM or as required by law. AECOM accepts no responsibility, and denies any liability whatsover, to any parry that uses or relies on this drawing without AECOM's express written

Data of Wind Direction Extracted from Kai Tak Wind Station of the Hong Kong Observatory

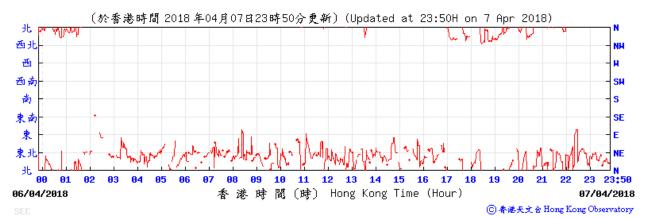


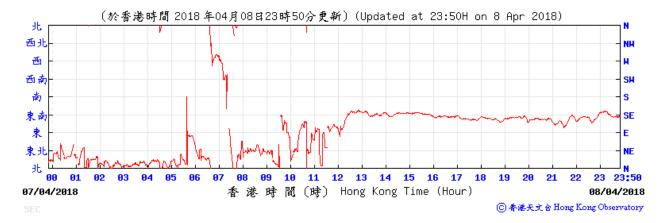


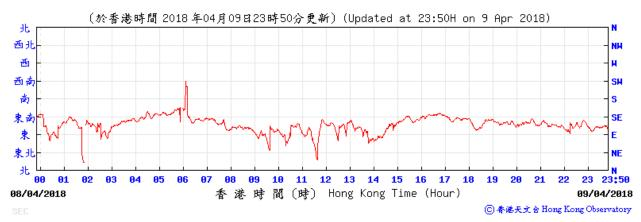


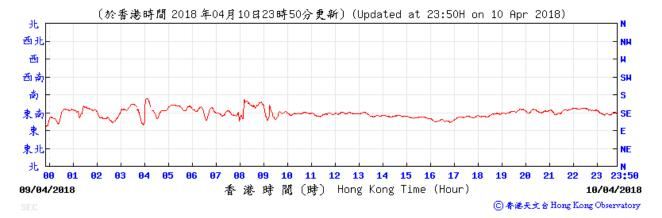


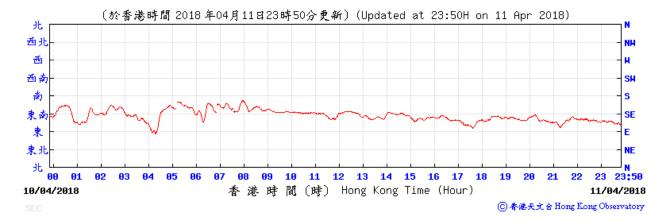




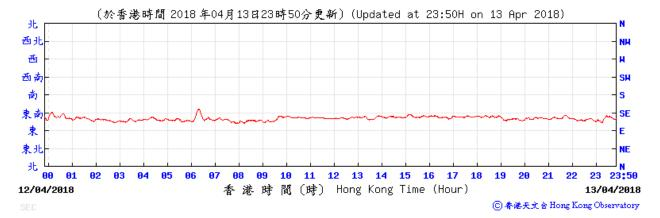


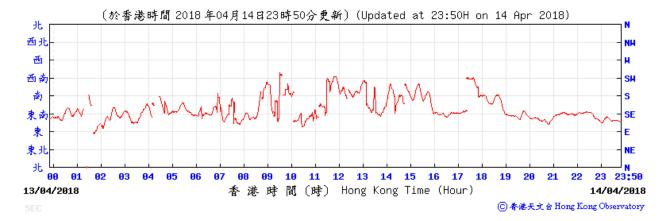


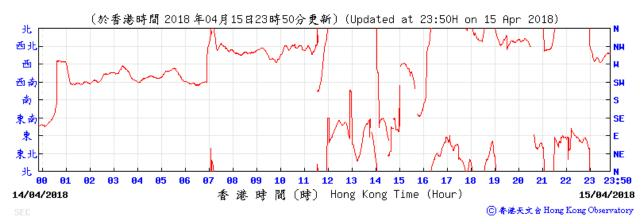


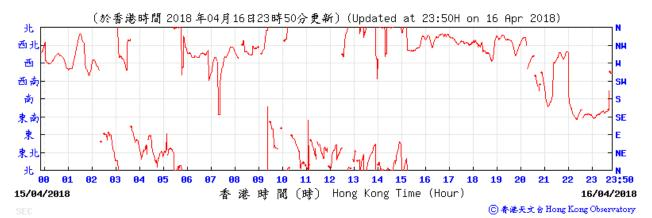


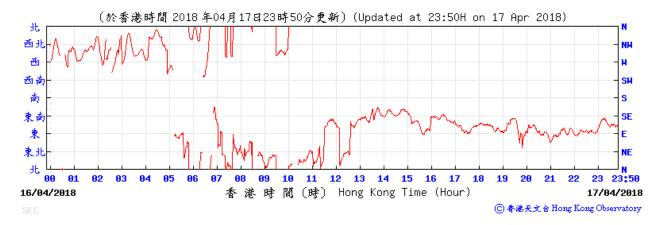


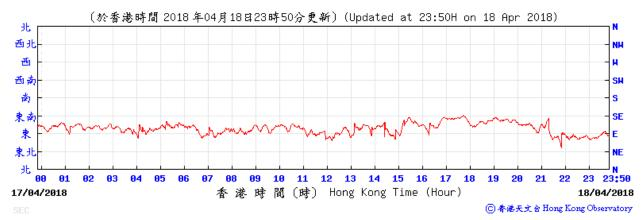








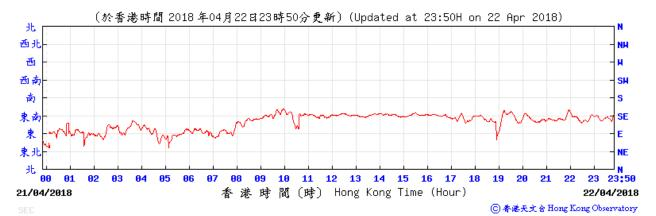




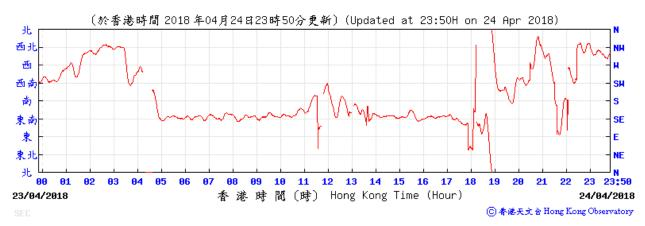


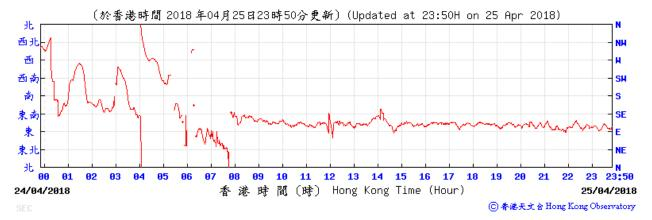




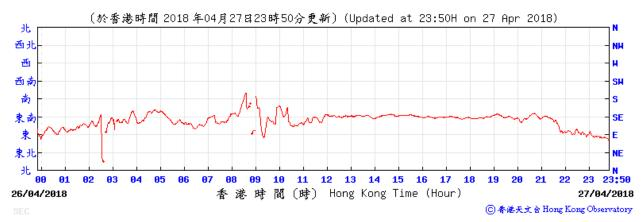


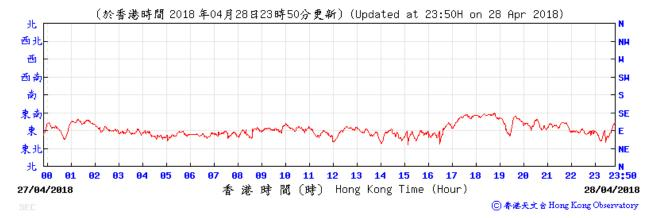


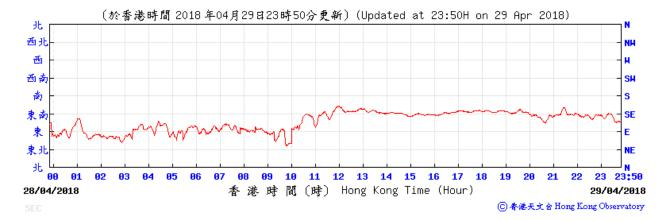


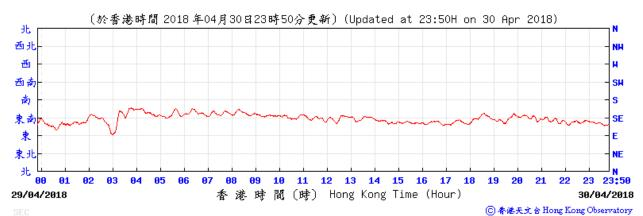












Data of Wind Speed Extracted from Kai Tak Wind Station of the Hong Kong Observatory

